

# India Meteorological Department (Ministry of Earth Sciences)

## HOURLY UPDATE ON SEVERE CYCLONIC STORM 'TAUKTAE' OVER SAURASHTRA

### **BULLETIN NO. 25**

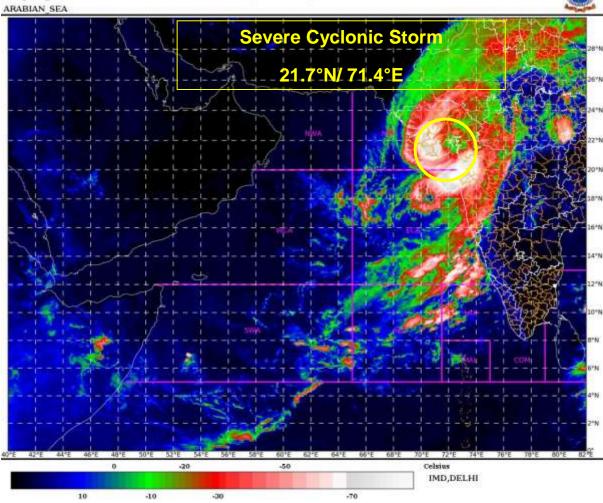
DATE: 18-05-2021 TIME OF ISSUE: 1130 HRS IST

DATE/TIME (IST) OF	BASED ON 18-05-2021 (1030 HRS IST)
DATE/TIME (IST) OF OBSERVATION	BASED ON 16-05-2021 (1030 HRS 151)
LOCATION	THE SEVERE CYCLONIC STORM 'TAUKTAE' LAY CENTRED AT
LATITUDE/LONGITUDE	1030 HRS IST OF 18 <sup>TH</sup> MAY 2021 OVER SAURASHTRA, NEAR
	LAT. 21.7°N AND LONG. 71.4°E, ABOUT <b>200 KM SOUTHWEST OF</b>
	AHMEDABAD, 115 KM SOUTH-SOUTHWEST OF
	SURENDRANAGAR AND 20 KM EAST-NORTHEAST OF AMRELI.
CURRENT INTENSITY	95-105 KMPH GUSTING TO 115 KMPH
NEAR CENTRE	
PAST MOVEMENT	SEVERE CYCLONIC STORM ' <b>TAUKTAE</b> ' MOVED NORTHEAST WARDS WITH A SPEED OF 6 KMPH DURING PAST 06 HOURS.
FORECAST MOVEMENT	IT WOULD MOVE NORTH-NORTHEASTWARDS AND WEAKEN
AND INTENSITY	GRADUALLY INTO A CYCLONIC STORM DURING NEXT 03
	HOURS.
	LIGHT TO MODERATE RAINFALL AT MANY PLACES WITH
FORECAST RAINFALL	HEAVY TO VERY HEAVY FALLS AT ISOLATED PLACES OVER GUJARAT REGION AND SAURASHTRA ON 18 <sup>TH</sup> MAY.
FORECAST WIND SPEED	GALE WIND SPEED REACHING 85-95 KMPH GUSTING TO 105
(KMPH)	KMPH IS LIKELY TO PREVAIL OVER GULF OF KHAMBAT AND
	ADJOINING NORTHEAST ARABIAN SEA DURING NEXT 06 HOURS. IT IS LIKELY TO REDUCE GRADUALLY THEREAFTER.
	GALE WIND SPEED REACHING 40-50 GUSTING TO 60 KMPH
	ALONG & OFF EXTREME NORTH MAHARASHTRA COAST DURING NEXT 06 HOURS.
	GALE WINDS SPEED REACHING 95-105 KMPH GUSTING TO 115 KMPH LIKELY TO PREVAIL OVER AMRELI, BHAVNAGAR,
	BOTAD, 85-95 KMPH GUSTING TO 105 KMPH OVER
	SURENDRANAGAR, RAJKOT, ANAND, SOUTH AHMEDABAD : 55-
	65 KMPH GUSTING TO 75 KMPH OVER DIU, GIR SOMNATH,
	JUNAGARH, KHEDA, BHARUCH, JAMNAGAR, PORBANDAR &
	MORBI DURING NEXT 06 HOURS AND GRADUALLY DECREASE

THEREAFTER.		
	SQUALLY WIND SPEED REACHING 45-55 KMPH GUSTING TO 65 KMPH LIKELY TO PREVAIL ALONG AND OFF DADRA, NAGAR HAVELI, DAMAN, VALSAD, NAVSARI, SURAT, DISTRICTS AND 35-45 KMPH GUSTING TO 55 KMPH OVER DEVBHOOMI DWARKA & KUTCH DURING NEXT 06 HOURS AND GRADUALLY DECREASE THEREAFTER.	
	SQUALLY WIND SPEED REACHING 45-55 KMPH GUSTING TO 65 KMPH IS LIKELY TO PREVAIL OVER SOUTH RAJASTHAN FROM THE EVENING OF 18 <sup>TH</sup> TILL 19 <sup>TH</sup> EARLY MORNING.	
FORECAST STORM	TIDAL WAVE ABOVE ASTRONOMICAL TIDE IS LIKELY TO	
SURGE	INUNDATE COASTAL AREAS DURING NEXT 03 HOURS, AS PER DETAILS BELOW:	
	ABOUT 1-2 METER (M) OVER ANAND, AMRELI, GIR SOMNATH, DIU & BHAVNAGAR, BHARUCH, SOUTHERN PARTS OF AHMEDABAD DURING NEXT 03 HOURS.	
FORECAST FOR	ISOLATED HEAVY RAINFALL LIKELY OVER NORTH KONKAN	
	DURING NEXT 06 HOURS.	
COASTAL	SQUALLY WIND SPEED REACHING 45-55 GUSTING TO 65 KMPH	
MAHARASHTRA	ALONG & OFF EXTREME NORTH MAHARASHTRA COAST AND	
	SPEED REACHING 40-50 GUSTING TO 60 KMPH ALONG & OFF REMAINING PARTS OF NORTH MAHARASHTRA COAST DURING	
	NEXT 03 HOURS.	
REALISED WEATHER	WIND REPORTED AT 1030 HOURS IST OF 18.05.2021:	
TOTAL TIEN	BHAVNAGAR: 72 KMPH, AMRELI: 37 KMPH, DIU; 43 KMPH,	
	RAJKOT: 43 KMPH, PORBANDER: 39 KMPH, SURAT: 53 KMPH,	
GUJARAT & DIU	KESHOD: 30 KMPH.	
	RAINFALL IN CM (REPORTED DURING 0830 HOURS IST OF	
	17.05.2021 TO 0830 HOURS IST OF 18.05.2021): BAGASARA	
	(AMRELI DISTT): 21.2 CM, SURAT- 9.3 CM, DIU: 8.6 CM,	
	BHAVNAGAR: 7.8 CM, AMRELI – 12.5, GIR GADHADA (GIR	
	SOMENATH)-18.5, UNA (GIR SOMENATH): 17.5 CM, UMERGAM	
	(VALSAD): 18.3 CM, SAVARKUNDLA (AMRELI): 16.7 CM, PALITANA (BHAVNAGAR): 15.8 CM, AMRELI (AMRELI); 131 CM,	
	MAHUA (BHAVNAGAR): 12.8 CM, RAJULA (AMRELI): 12.7;	
	KHAMBHA (AMRELI): 12.7 CM, BABRA (AMRELI): 12.7 CM,	
	GADHDA (BOTAD): 10.5 CM, VISAVDAR (JUNAGARH): 9.7 CM,	
	UMRALA (BHAVNAGAR): 8.5 CM, DHARI (AMRELI): 7.2 CM,	
	BHAVNAGAR (BHAVNAGAR): 7.1 CM, JESAR (BHAVNAGAR): 6.8	
	CM	

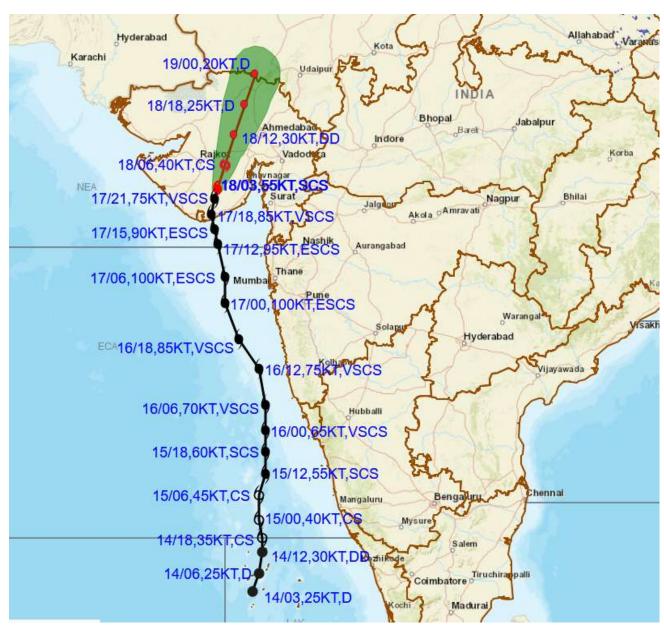
SAT: INSAT-3D IMG IMG\_TIR1\_TEMP 10.8 um 18-05-2021/(0400 to 0427) GMT 18-05-2021/(0930 to 0957) IST







# OBSERVED AND FORECAST TRACK ALONGWITH CONE OF UNCERTAINTY OF SEVERE CYCLONIC STORM "TAUKTAE" OVER SAURASHTRA BASED ON 0300 UTC OF 18<sup>TH</sup> MAY, 2021





L: LOW PRESSURE AREA

WML: WELL MARKED LOW PRESSURE AREA

D: DEPRESSION (17-27 KT)


DD: DEEP DEPRESSION (28-33 KT) CS: CYCLONIC STORM (34-47 KT)

SCS: SEVERE CYCLONIC STORM (48-63KT)

VSCS: VERY SEVERE CYCLONIC STORM (64-89 KT)

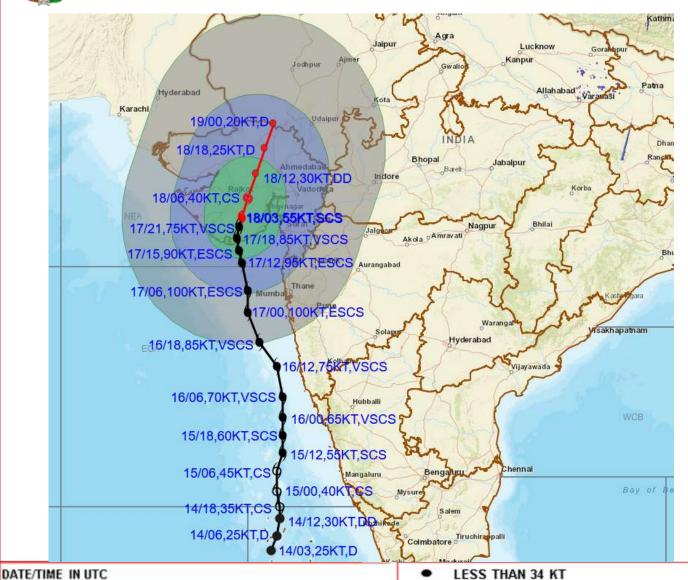
ESCS: EXTREMELY SEVERE CYCLONIC STORM (90-119 KT)

SuCS: SUPER CYCLONIC STORM @ 120 KT)





#### OBSERVED AND FORECAST TRACK ALONGWITH QUADRANT **WIND** SEVERE **DISTRIBUTION OF** CYCLONIC STORM "TAUKTAE" **OVER** SAURASHTRA BASED ON 0300 UTC OF 18<sup>TH</sup> MAY, 2021



IST=UTC + 0530 L: LOW PRESSURE AREA WML: WELL MARKED LOW PRESSURE AREA D: DEPRESSION (17-27 KT) DD: DEEP DEPRESSION (28-33 KT) CS: CYCLONIC STORM (34-47 KT) SCS: SEVERE CYCLONIC STORM (48-63KT) VSCS: VERY SEVERE CYCLONIC STORM (64-89 KT)

ESCS: EXTREMELY SEVERE CYCLONIC STORM (90-119 KT)

Sucs: SUPER CYCLONIC STORM @ 120 KT)

LESS THAN 34 KT 34-47 KT ≥ 48 KT **OBSERVED TRACK** FORECAST TRACK CONE OF UNCERTAINTY AREA OF MAXIMUM SUSTAINED WIND SPEED: 28-33 KT (52-61 KMPH) 34-49 KT (62-91 KMPH) 50-63 KT (92-117 KMPH) ≥ 64 KT (≥118 KMPH)

IMPACT OVER THE SEA			
MSW (knot/kmph)	Impact	Action	
28-33 (52-61)	Very rough seas	Total suspension of fishing operations	
34-49 (62-91)	High to very high seas	Total suspension of fishing operations	
50-63 (92-117)	Very high seas	Total suspension of fishing operations	
≥ 64 (≥118)	Phenomenal	Total suspension of fishing operations	

## HEAVY RAINFALL WARNING FOR GUJARAT STATE TILL 0830 HOURS IST OF 19<sup>TH</sup> MAY



HEAVY RAINFALL WARNING FOR GUJARAT STATE FROM 0830 HOURS IST OF  $18^{\text{TH}}$  TO 0830 HOURS IST OF  $19^{\text{TH}}$  MAY

### WIND WARNING FOR GUJARAT STATE FOR NEXT 06 HOURS

